

Published on Олексій Сердюк (https://oleksii.name)

Головна > Проекти > Архівні проекти > Algorithms of using GIS means in the specialized tasks of managing graphical objects of forestry

Algorithms of using GIS means in the specialized tasks of managing graphical objects of forestry [1]

Підтримувані платформи: • Windows

Мови інтерфейсу: • Українська

Технології: VBA MS SQL

Опис:

The Degree project "Algorithms of using GIS means in the specialized tasks of managing graphical objects of forestry". A part of the software complex developed in the Institute of Problems of Mathematical Machines and Systems of the National Academy of Sciences of Ukraine for a government production association "Укрдержліспроект" (Ukrainian state forest management production association).

This project was used to detect conflicts in the forestry database:

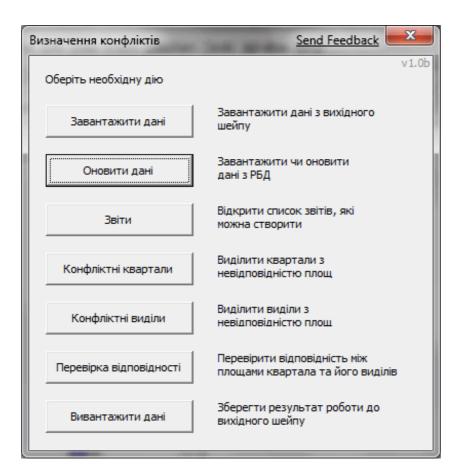
- finding sections and quarters of the forestry map that overlapped;
- finding sections and quarters that had different sizes recorded in the forestry database (MS SQL Server) and in the forestry map (ArcMap);
- finding sections that contained quarters, where total size of quarters wasn't equal to the section size;
- generating HTML reports based on the detected conflicts.

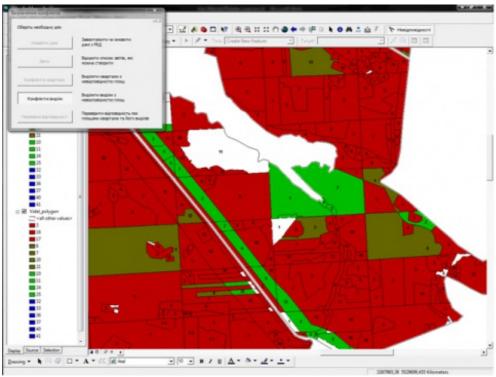
Мій внесок:

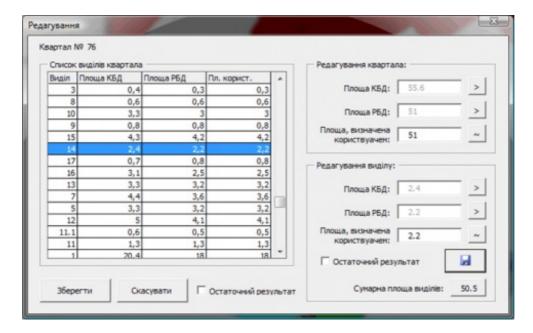
The Degree project was developed together with my classmate: my focus was on the code and his — on the documentation. Implemented as VBA add-in for ArcMap component of ESRI ArcGIS Desktop.

Скріншоти:

1







Copyright © 2014-2018 Oleksii Serdiuk.

URL джерела (modified on 16.05.2014 - 20:03): https://oleksii.name/uk/projects/archived/degree

Посилання

[1] https://oleksii.name/uk/projects/archived/degree